

# The Nevada Conservation Credit System (CCS)

#### State-Managed Lands and Greater Sage Grouse Habitat

Sagebrush Ecosystem Technical Team (SETT)

Kelly McGowan, Program Manager

Katie Andrle, NDOW

Dan Huser, NDF

Ethan Mower, NDA

Kathleen Petter, NDSL



#### State-Owned Lands in GRSG Habitat

State-Owned Lands in GRSG Habitat Management Categories	Approx. Acres
PHMA	12,631
GHMA	20,399
ОНМА	12,911
TOTAL	45,941



#### State-Managed Lands in GRSG Habitat

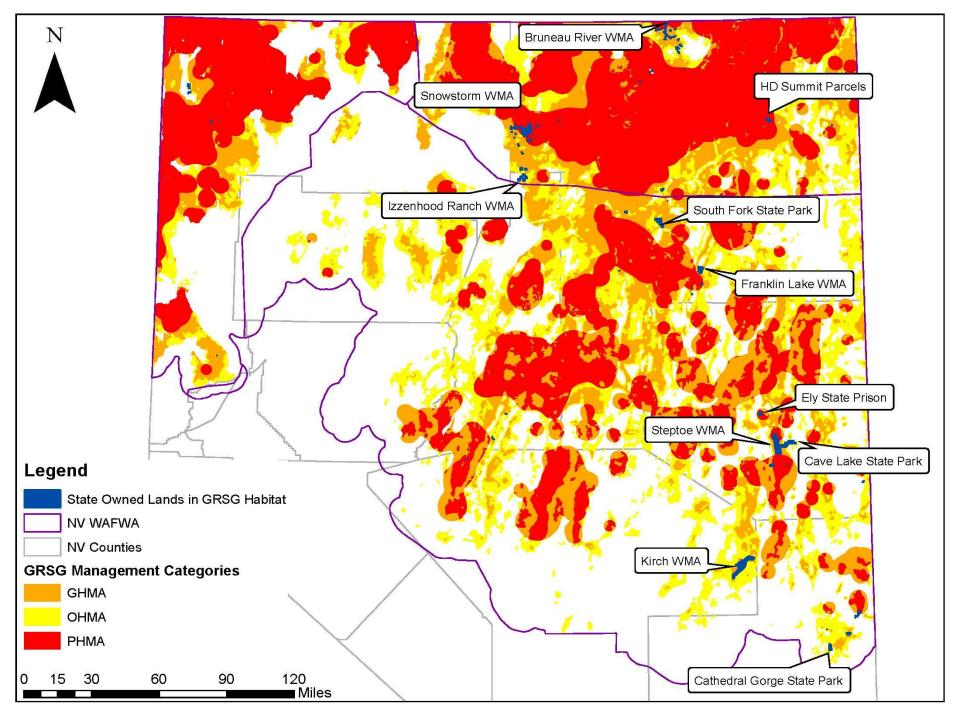
State-Owned Lands with Greater than 1,000 acres in GRSG Habitat Management Categories	Approx. Acres in GRSG Habitat
Bruneau River Wildlife Management Area	3,501
Cathedral Gorge State Park	1,677
Cave Lake State Park	1,965
Ely State Prison	1,019
Franklin Lake Wildlife Management Area	1,062
HD Summit Parcels	1,017
Izzenhood Ranch Wildlife Management Area	3,832
Kirch Wildlife Management Area	6,779
Snowstorm Wildlife Management Area	7,214
South Fork State Park	1,840
Steptoe Wildlife Management Area	12,211

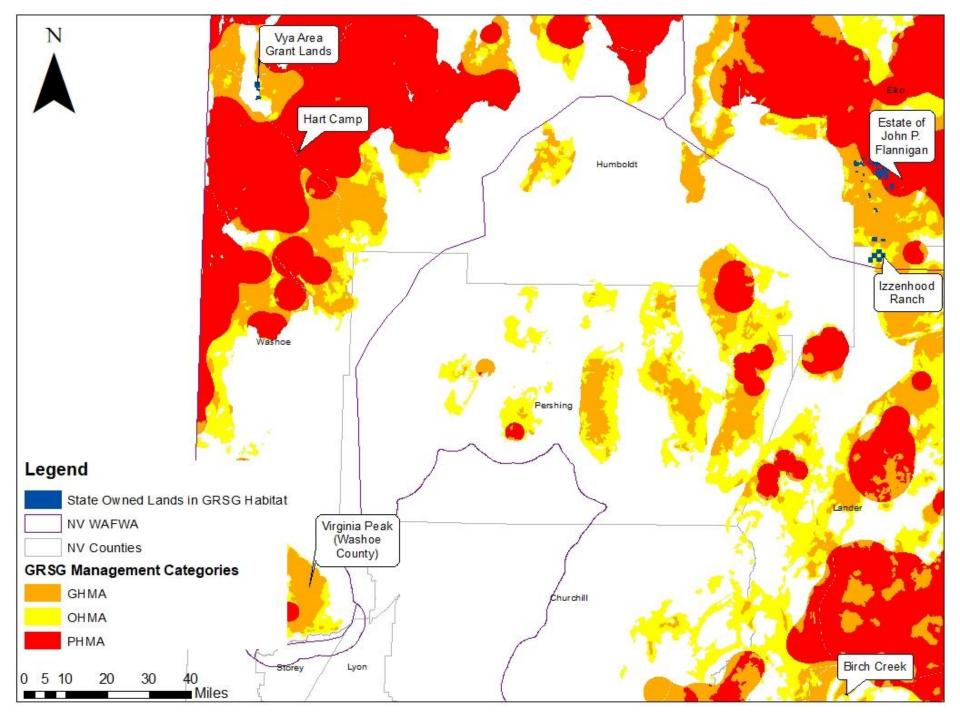


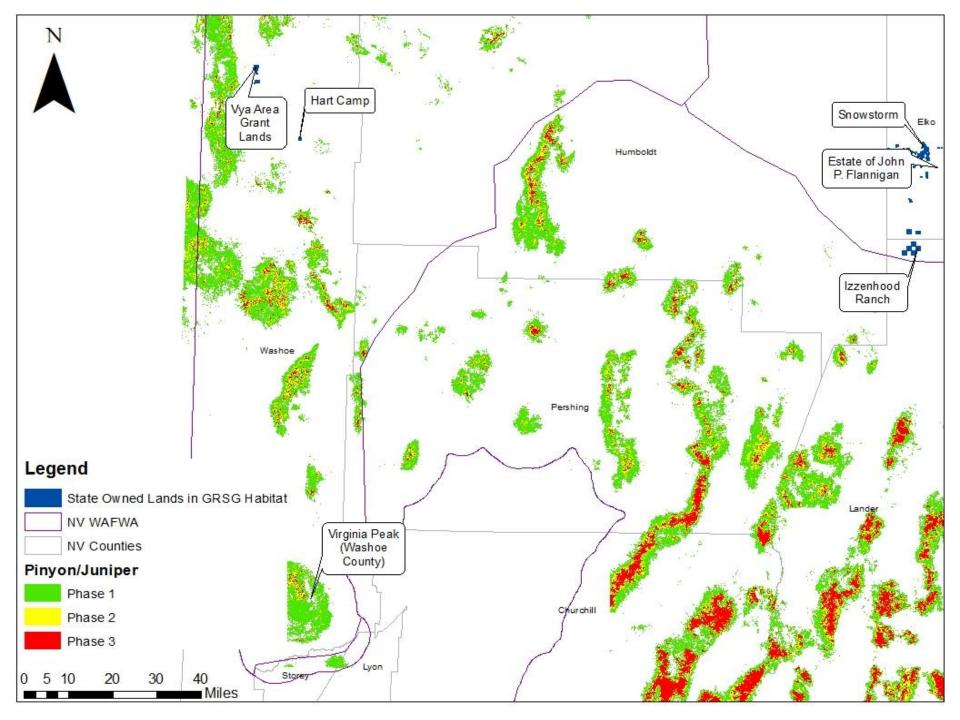
#### Regulation Impact on State-Managed Lands

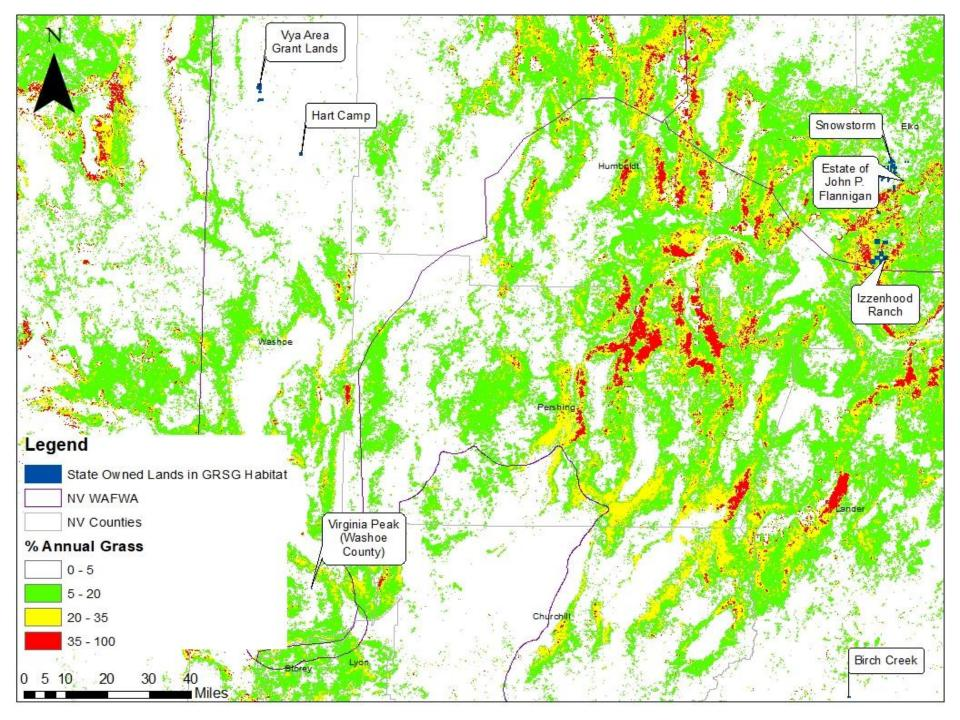
- We anticipate the State to be required to mitigate for anthropogenic disturbances as defined in the State Plan.
- Campgrounds, minor buildings, sewer lines, trails, signs, and parking lots are not currently considered disturbances within the CCS and will not require mitigation.

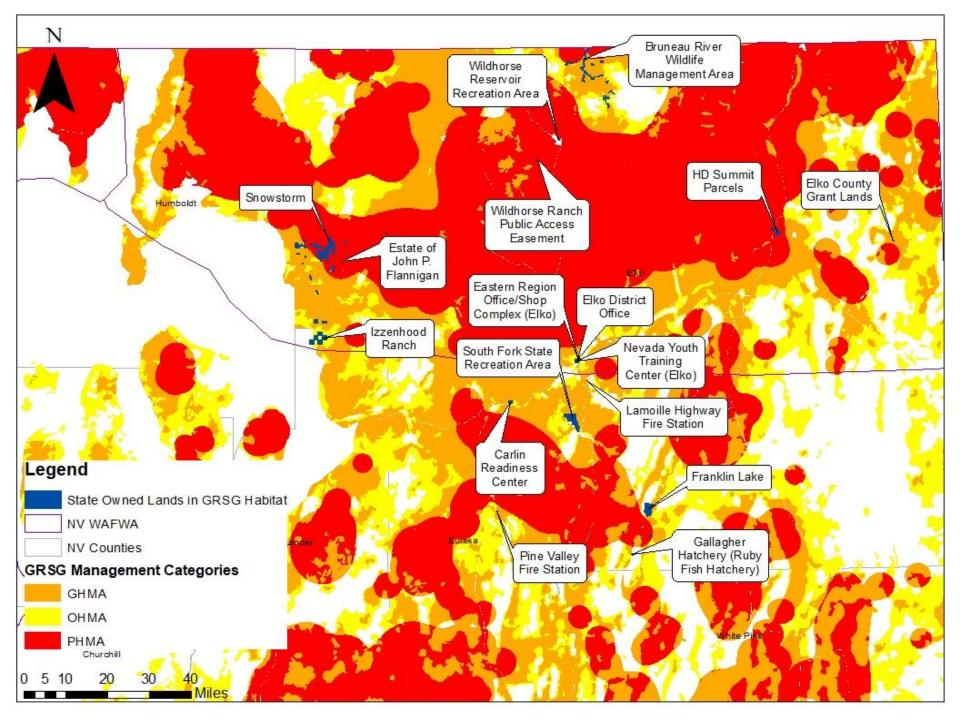
TYPE	SUBTYPE			
Towers	Communications			
Towers	Meteorological			
Powerlines*	Nest Facilitating			
	Non-Nest Facilitating			
	Active – Large			
	Active – Med or Small			
Mines	Inactive – Large			
	Inactive – Med or Small			
	Ancillary – Large			
	Ancillary – Med or Small			
Oil & Gas Wells	Producing			
	Inactive			
Urban, Suburban,	Med – High			
Ex-Urban Development	Low			
	Interstate			
Roads	High Use – Paved or			
	Improved; Commercial			
	Low Use – Improved; Local			
	Geothermal			
Renewable	Ancillary – Geothermal			
	Solar			
	Wind			

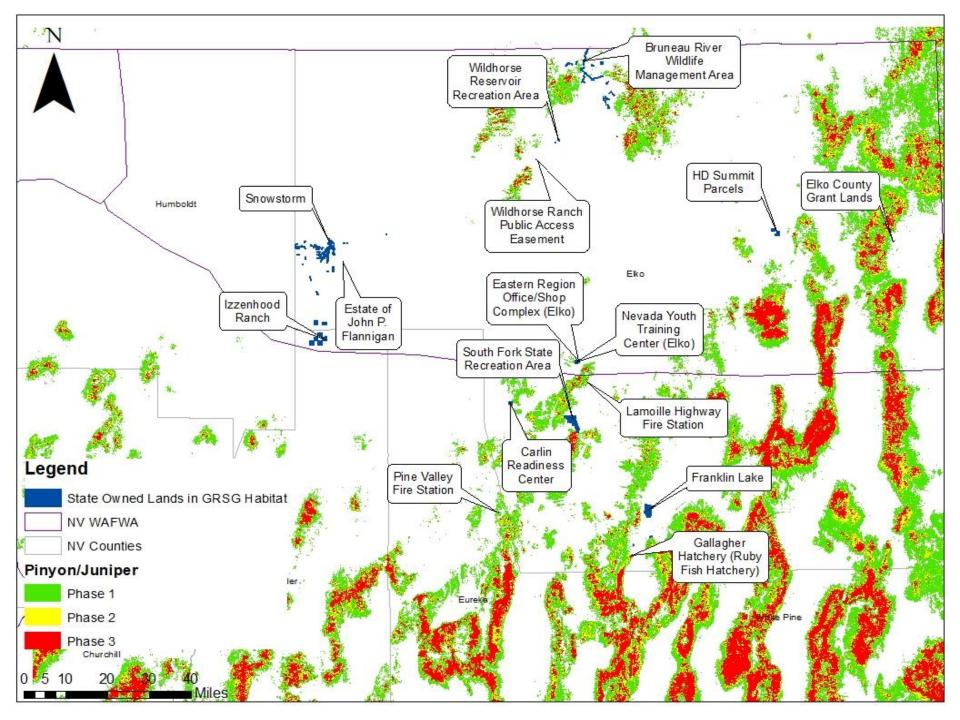


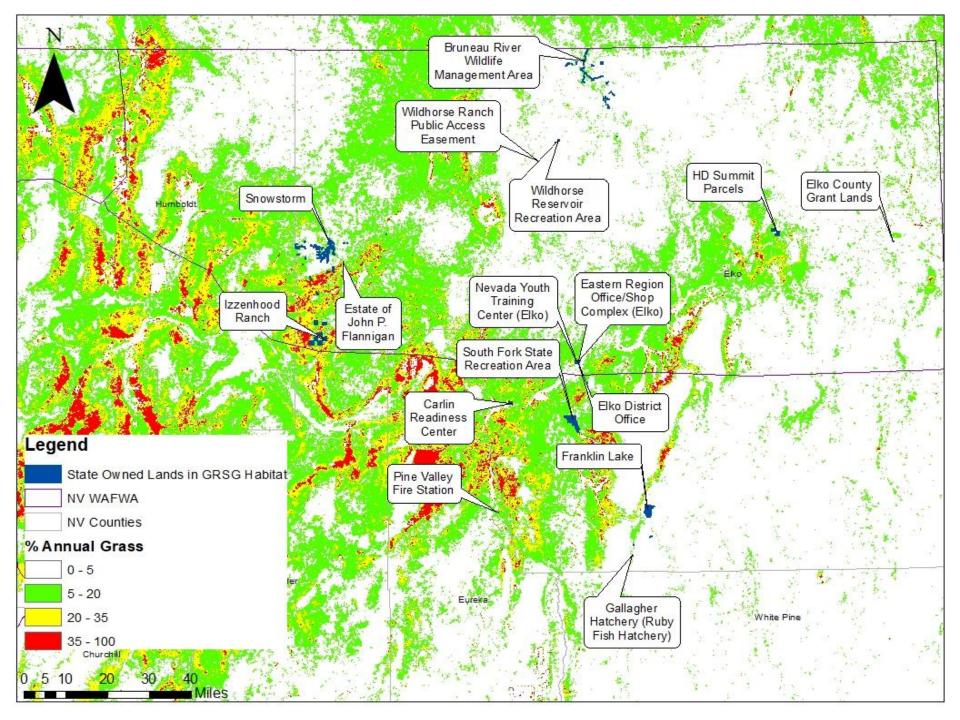


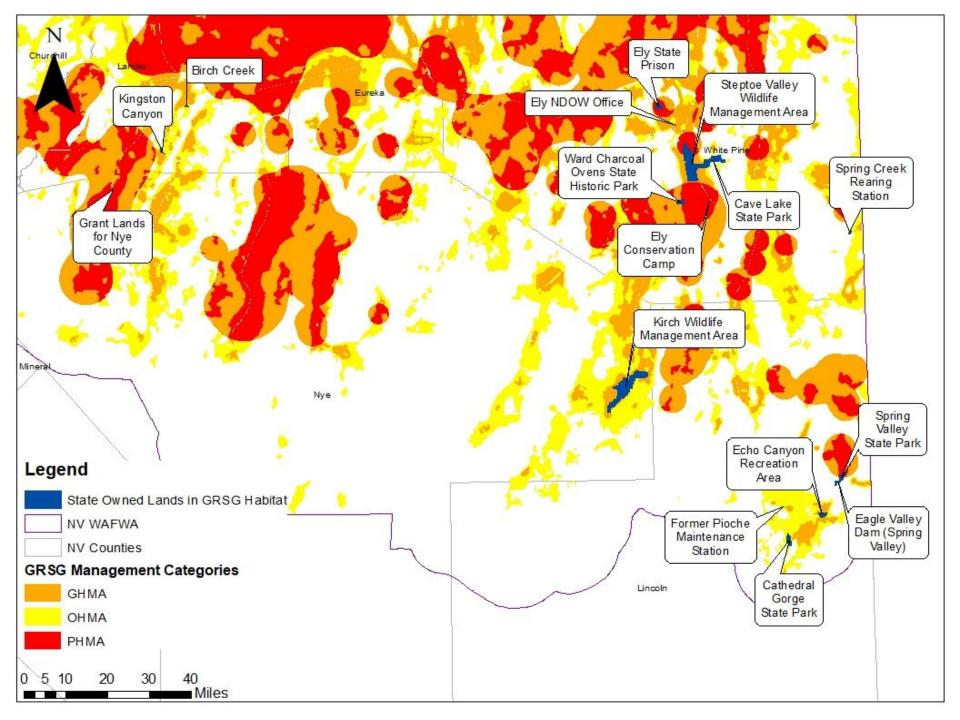


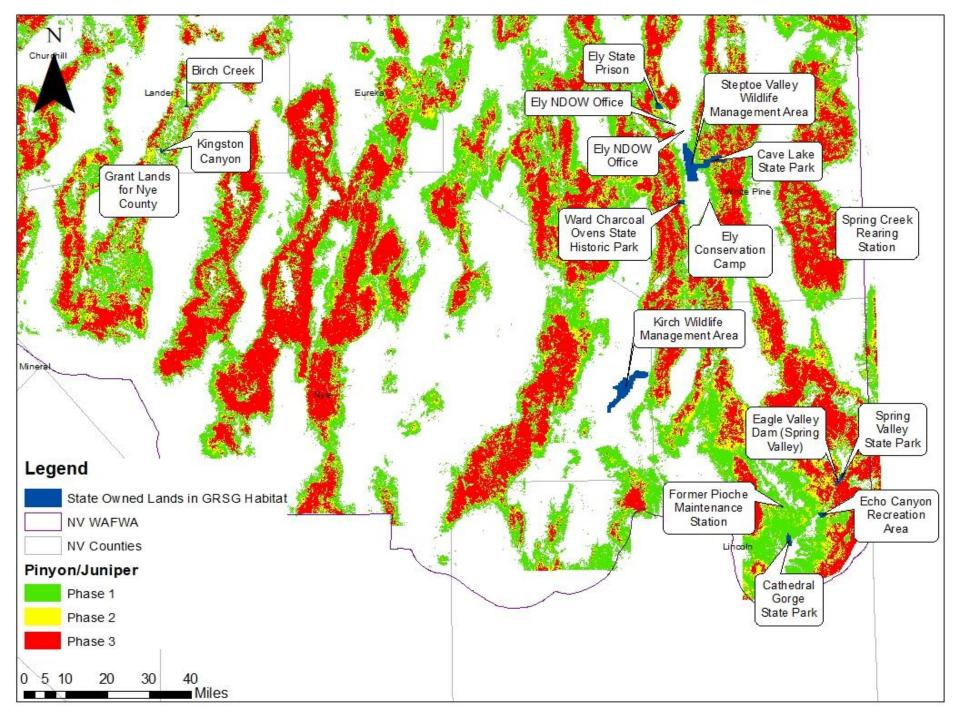


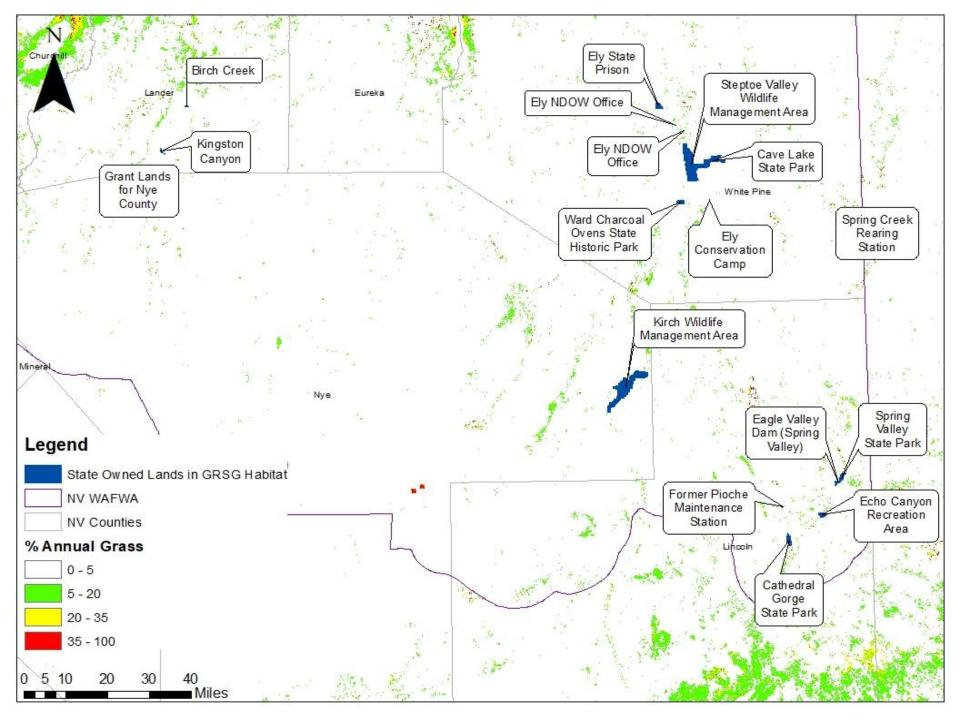














	Management	Management	<b>Total Acres of</b>	0 0 1
	Category	Category Acres	Property	Total Acreage
ELKO				
CFS-12-0 - Nevada Youth Training Center (Elko)			473.83	
	GHMA	345.80		72.98%
	ОНМА	126.97		26.80%
FOR-11-0 - Lamoille Highway Fire Station			0.79	
	GHMA	0.00		0.01%
FOR-17-0 - Elko District Office			2.48	
	GHMA	1.61		64.75%
	ОНМА	0.87		35.25%
GRANT-3-0 - Elko County Grant Lands			41.18	
	GHMA	41.18		100.00%
NG-30-0 - Carlin Readiness Center			424.54	
	GHMA	416.98		98.22%
	ОНМА	7.56		1.78%
NV-6-0 - Estate of John P. Flannigan			0.06	
	РНМА	0.06		100.00%
PARKS-54-0 - Wildhorse Reservoir Recreation Area			119.59	
	PHMA	119.11		99.60%
PARKS-60-0 - South Fork State Recreation Area			3,903.05	
	GHMA	871.47		22.33%
	ОНМА	968.25		24.81%
WL-108-0 - Eastern Region Office/Shop Complex (Elko)			2.98	
	GHMA	2.98		100.00%
WL-115-0 - Izzenhood Ranch (also spans Eureka County)			4,196.36	
	GHMA	972.70		23.18%
	ОНМА	0.21		0.00%



	Management Category	Management Category Acres	Total Acres of Property	Management Category % of Total Acreage
ELKO (cont.)	20.0280.7			
WL-118-0 - Snowstorm			7,239.14	
	РНМА	5,911.71		81.66%
	GHMA	863.25		11.92%
	ОНМА	438.75		6.06%
WL-120-0 - HD Summit Parcels			1,035.30	
	РНМА	1,017.18		98.25%
WL-135-0 - Wildhorse Ranch Public Access Easement			2.50	
	РНМА	2.50		100.00%
WL-51-0 - Bruneau River Wildlife Management Area			3,501.80	
	РНМА	523.27		14.94%
	GHMA	1,772.64		50.62%
	ОНМА	1,205.10		34.41%
WL-60-0 - Franklin Lake			3,188.10	
	РНМА	118.14		3.71%
	GHMA	427.40		13.41%
	ОНМА	516.14		16.19%
WL-95-0 - Gallagher Hatchery (Ruby Fish Hatchery)			67.64	
	ОНМА	5.88		8.69%



	Management Category	Management Category Acres	Total Acres of Property	Management Category % of Total Acreage
EUREKA	<u> </u>	<u> </u>		
FOR-31-0 - Pine Valley Fire Station			26.27	
	GHMA	26.27		100.00%
WL-115-0 - Izzenhood Ranch (also in Elko County)			4,196.36	
	ОНМА	2,859.20		68.14%
WL-25-0 - Kingston Canyon			182.06	
	GHMA	114.44		62.86%
	ОНМА	65.57		36.02%
WL-28-0 - Birch Creek			74.14	
	ОНМА	74.14		100.00%
LINCOLN				
NV-23-0 - Former Pioche Maintenance Station			8.18	
	ОНМА	5.14		62.83%
PARKS-2-0 - Cathedral Gorge State Park			1,756.85	
	ОНМА	1,677.31		95.47%
PARKS-39-0 - Spring Valley State Park			916.81	
	PHMA	328.26		35.80%
	ОНМА	398.49		43.46%
PARKS-44-0 - Echo Canyon Recreation Area			1,055.27	
	GHMA	375.59		35.59%
WL-37-0 - Eagle Valley Dam (Spring Valley)			104.68	
	ОНМА	72.69		69.44%



	Management Category	Management Category Acres	Total Acres of Property	Management Category % of Total Acreage
NYE				
GRANT-5-0 - Grant Lands for Nye County			462.72	
	РНМА	39.90		8.62%
WL-17-0 - Kirch Wildlife Management Area			14,907.77	
	GHMA	4,507.08		30.23%
	ОНМА	2,271.98		15.24%
WASHOE				
GRANT-6-2 - Vya Area Grant Lands			1,345.52	
	ОНМА	129.93		9.66%
INFO-18-0 - Virginia Peak (Washoe County)			2.62	
	GHMA	2.62		100.00%
WL-49-0 - Hart Camp			162.40	
	PHMA	162.40		100.00%



	Management Category	Management Category Acres	Total Acres of Property	Management Category % of Total Acreage
WHITE PINE				
PARKS-42-0 - Cave Lake State Park			4,063.04	
	GHMA	1,095.08		26.95%
	ОНМА	870.31		21.42%
PARKS-9-0 - Ward Charcoal Ovens State Historic Park			861.15	
	PHMA	314.52		36.52%
	GHMA	506.71		58.84%
PRIS-10-0 - Ely State Prison			1,040.47	
	PHMA	1,018.66		97.90%
WL-106-0 - Steptoe Valley Wildlife Management Area			12,806.39	
	РНМА	3,060.78		23.90%
	GHMA	8,055.70		62.90%
	ОНМА	1,094.10		8.54%
WL-16-0 - Spring Creek Rearing Station			198.23	
	ОНМА	119.42		60.24%
WL-76-0 - Ely NDOW Office			2.52	
	ОНМА	2.52		100.00%